

MISSOURI HIGHWAYS and TRANSPORTATION COMMISSION

JEFFERSON CITY, MISSOURI

SUPPLEMENTAL PLANS TO JULY 2023 MISSOURI STANDARD PLANS FOR HIGHWAY CONSTRUCTION

EFFECTIVE October 1, 2023

MISSOURI HIGHWAYS AND TRANSPORTATION COMMISSION

TANDARD NO.	DRAWING TITLE	NO. OF SHEETS	EFFECTIVE DATE	STANDARD NO.	DRAWING TITLE	NO. OF SHEETS	EFFECTIV DATE
203.00E	EXCAVATION AND EMBANKMENT – TYPICAL DETAILS	1	08/01/1998	606.40D	ONE-STRAND ACCESS RESTRAINT CABLE	2 3REE13	07/01/200
203.02F	UNDERGRADING – TYPICAL DETAILS	2	01/01/2004	606.41M	THREE-STRAND GUARD CABLE	7	04/01/202
203.10D	TABULATED EARTHWORK AND SECTION DATA	1	02/01/2009	606.50E	MIDWEST GUARDRAIL SYSTEM (MGS)	8	01/01/20
203.20G	SUPERELEVATION, SPIRALS AND WIDENING (UNDIVIDED HIGHWAY)	4	07/01/2017	606.51	MIDWEST GUARDRAIL SYSTEM (MGS) - MEDIAN PIER PROTECTION	2	04/01/20
03.21K	SUPERELEVATION, SPIRALS AND WIDENING (DIVIDED HIGHWAY)	3	07/01/2017	606.60B	MIDWEST GUARDRAIL SYSTEM (MGS) - VERTICAL BARRIER TRANSITIONS	6	07/01/20
203.22	SUPERELEVATION, SPIRALS AND WIDENING	2	07/01/2018	606.70B	MIDWEST GUARDRAIL SYSTEM (MGS) - THRIE BEAM RAIL ON BRIDGE	5	04/01/20
203.35A	MAILBOX TURNOUTS	1	08/01/1981	606.80C	MIDWEST GUARDRAIL SYSTEM (MGS) - TERMINAL ANCHOR ENDS	7	07/01/20
203.40G	TYPICAL DETAILS ON AND OFF RAMP	2	10/01/2007	606.81B	MASH - CRASHWORTHY END TERMINALS - TYPE A - GRADING LIMITS	1	10/01/20
203.41F	TYPICAL DETAILS ON AND OFF RAMPS (ROADWAY WITH 6:1 FORESLOPE)	2	01/01/1995	607.10V	CHAIN-LINK FENCE	1	02/01/20
203.50N	TYPICAL MEDIAN OPENINGS (DIVIDED HIGHWAYS)	2	04/01/2016	607.11H	CHAIN-LINK FENCE FOR RETAINING WALLS	1	06/01/20
203.61B	DRIVEWAY – TYPE I	1	07/01/2020	607.20G	WOVEN WIRE FENCE	2	07/01/20
203.62E	DRIVEWAY – TYPE II	2	07/01/2020	608.00K	PAVED APPROACHES	2	07/01/20
03.63C	DRIVEWAY – TYPE III	2	07/01/2020	608.10P	CONCRETE SIDEWALK	1	04/01/20
03.64E	DRIVEWAY – TYPE IV	2	07/01/2020	608.20E	CONCRETE STAIRS	2	04/01/2
03.65B	DRIVEWAY – TYPE V	1	07/01/2020	608.30A	CONCRETE MEDIAN STRIP	1	10/01/2
04.00D	EMBANKMENT CONTROL – MEASURING DEVICES	1	04/01/1983	608.40A	HANDRAILING	4	01/01/2
04.30	PORE PRESSURE MEASUREMENT DEVICES	1	03/01/1996	608.50A	CURB RAMPS	4	01/01/2
04.00 01.00C	TYPE A2 AND A3 SHOULDERS, SAFETY EDGE SM	3	07/01/2018	609.00Q	CONCRETE CURB, CURB AND GUTTER AND GUTTER	2	10/01/2
13.20	SCRUB SEAL BROOM CONFIGURATION	1	07/01/2004	609.15D	PAVED DITCHES	1	07/01/2
02.05S	CONCRETE PAVEMENT AND BASE APPURTENANCES FOR 15 FT. JOINT SPACING	1	04/01/2023	609.40U	DRAIN BASIN, SHOULDER PAVING AND FILL SLOPES AT BRIDGE ENDS	* 3	10/01/2
02.10L	DOWEL SUPPORTING UNITS	2	07/01/2023	609.60D	ROCK DITCH LINER	1	07/01/2
04.00L	CONCRETE APPROACH PAVEMENT	3	10/01/2022	609.70C	ROCK LINING FOR CULVERT OUTLET	1	10/01/2
04.00L	BIG BLOCK UNBONDED CONCRETE OVERLAY	1	07/01/2021	611.60R	CONCRETE SLOPE PROTECTION	1	07/01/2
02.00D	RIGHT-OF-WAY AND DRAIN MARKERS	2	01/01/2003	612.20E	SAND FILLED IMPACT ATTENUATORS	1	10/01/2
04.05D	PIPE CULVERT HEADWALLS – TYPE S	2	08/01/2006	613.00T	PAVEMENT REPAIR	4	01/01/2
04.10E	PIPE CULVERT HEADWALLS – ENERGY DISSIPATOR FOR 18" CONCRETE PIPE	1	07/01/2001	614.10U	GRATES AND BEARING PLATES		10/01/2
04.11E	PIPE CULVERT HEADWALLS – ENERGY DISSIPATOR FOR 24" CONCRETE PIPE	1	07/01/2001	614.11D	CURVED VANE GRATE AND FRAME	1	01/01/2
04.12E	PIPE CULVERT HEADWALLS – ENERGY DISSIPATOR FOR 30" CONCRETE PIPE	1	07/01/2001	614.30E	MANHOLE AND FRAME COVERS	2	07/01/1
04.13E	PIPE CULVERT HEADWALLS – ENERGY DISSIPATOR FOR 36" CONCRETE PIPE	1	07/01/2001	616.10BC	TEMPORARY TRAFFIC CONTROL DEVICES	* 9	10/01/20
604.14E	PIPE CULVERT HEADWALLS – ENERGY DISSIPATOR FOR 42" CONCRETE PIPE	1	07/01/2001	616.20	TEMPORARY TRAFFIC CONTROL PLANS - TWO-LANE ROADWAYS	5	07/01/2
04.15E	PIPE CULVERT HEADWALLS - ENERGY DISSIPATOR FOR 48" CONCRETE PIPE	1	07/01/2001	617.10M	PERMANENT CONCRETE TRAFFIC BARRIER	11	10/01/2
04.29C	DROP INLET - TYPE X	2	04/01/2018	617.20F	TEMPORARY CONCRETE TRAFFIC BARRIER	8	01/01/2
04.30G	CONCRETE MANHOLES	2	02/01/2009	619.10J	PAVEMENT EDGE TREATMENT	1	10/01/2
04.40G	PIPE COLLARS	2	07/01/2021	620.00N	PAVEMENT MARKING	6	10/01/2
604.70	SLOTTED DRAIN	2	03/01/1994	620.10G	TEMPORARY PAVEMENT MARKING	5	07/01/2
605.10I	PAVEMENT UNDERDRAINAGE	2	06/01/2013	625.00	HOLE PATTERN FOR PAVEMENT SLAB STABILIZATION	1	10/01/1
06.00AY	GUARDRAIL	7	01/01/2020	626.00H	RUMBLE STRIPS	2	07/01/2
06.01F	MEDIAN PIER PROTECTION	9	04/01/2021	020.0011		2	01/01/2
06.22U	BRIDGE ANCHOR SECTION - SAFETY BARRIER CURB ON BRIDGE	6	07/01/2016				
06.23J	BRIDGE ANCHOR SECTION - THRIE BEAM RAIL ON BRIDGE	5	07/01/2016				
06.30L	GUARDRAIL - TERMINAL ANCHOR ENDS	7	04/01/2021				
606.30L	CRASHWORTHY END TERMINALS - TYPE A - GRADING LIMITS	1	10/01/2019				
00.310			10/01/2019				

* REVISED OR ADDED SINCE JULY 2023

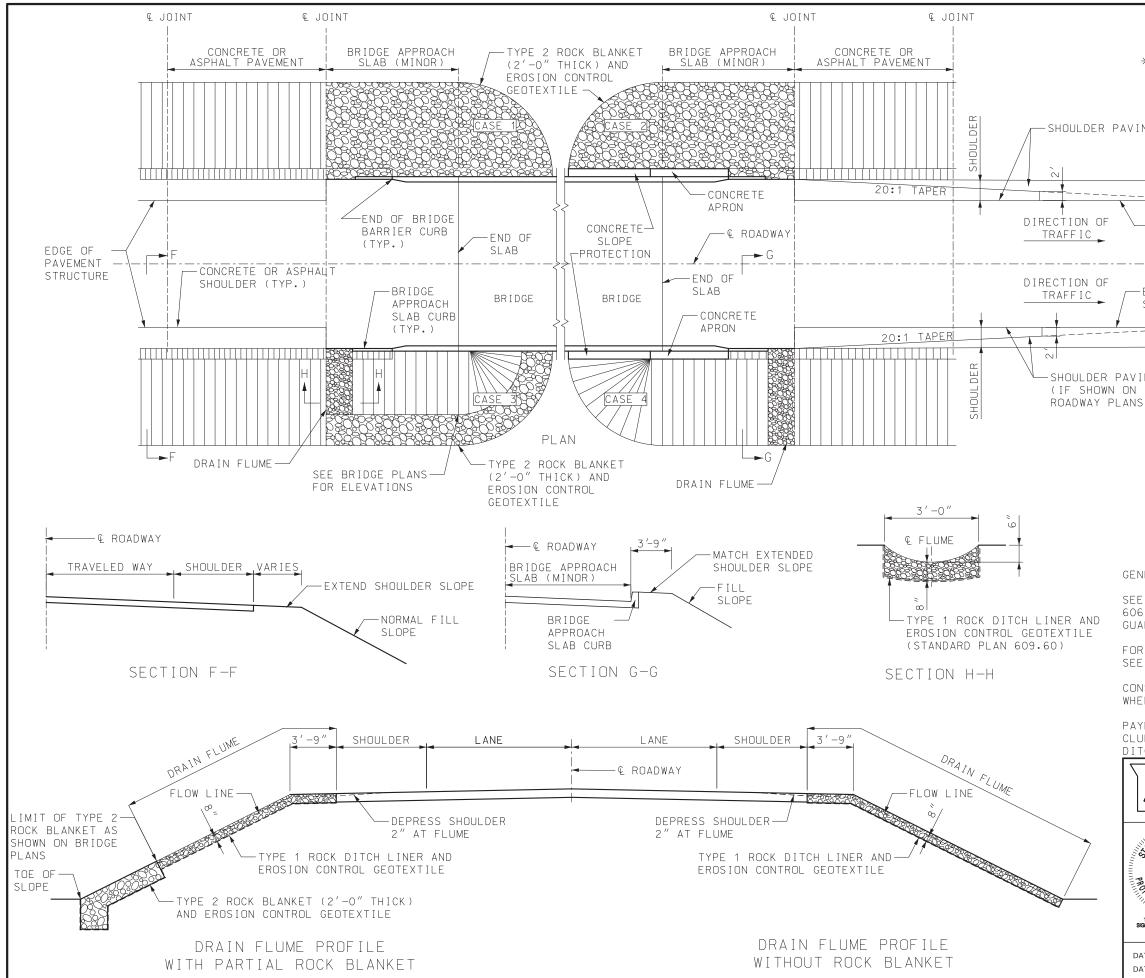
SHEET 1 OF 2

EFFECTIVE: 10/01/2023

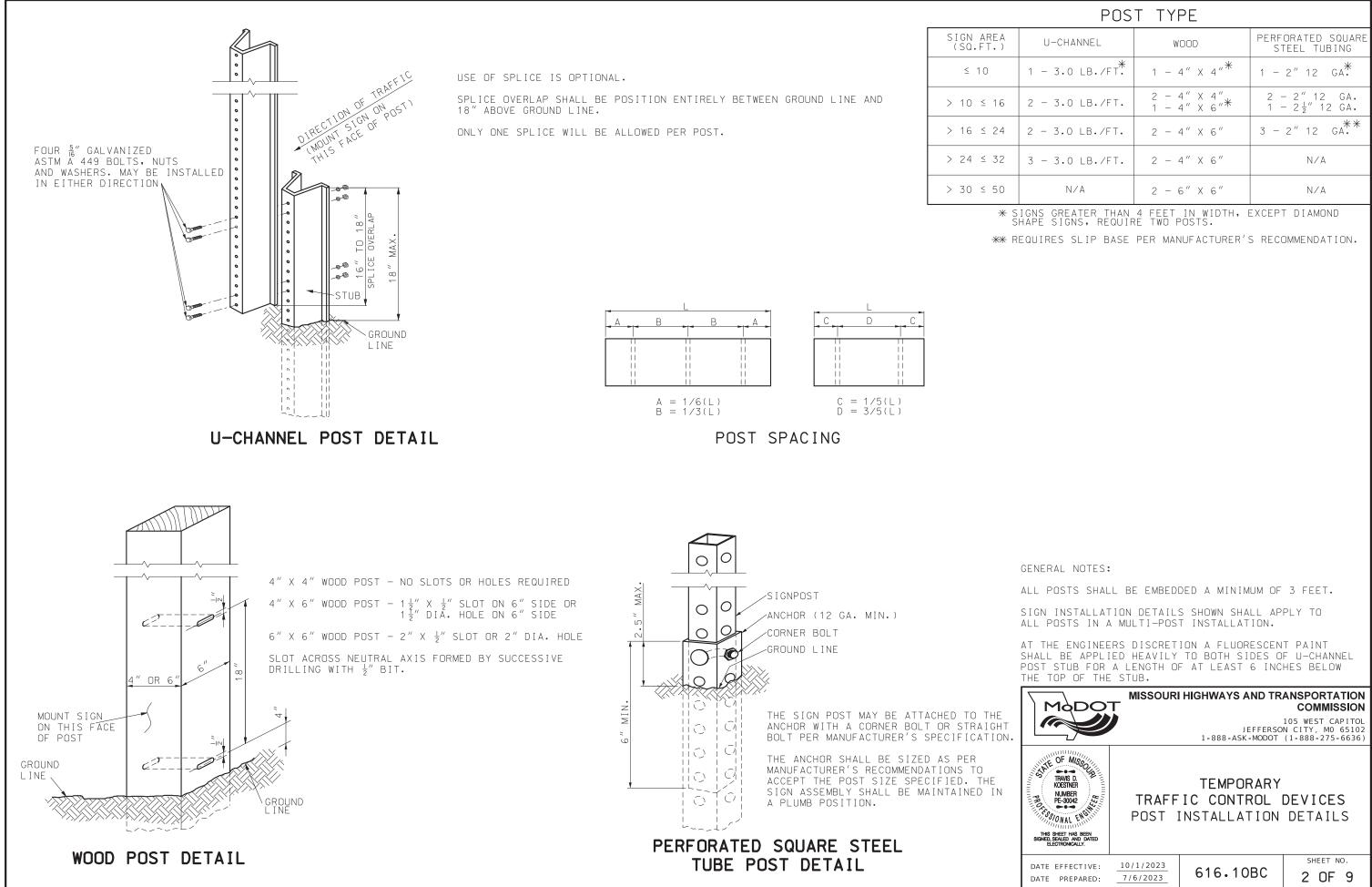
MISSOURI HIGHWAYS AND TRANSPORTATION COMMISSION MISSOURI STANDARD PLANS FOR HIGHWAY CONSTRUCTION

TANDARD NO.	DRAWING TITLE	NO. OF SHEETS	EFFECTIVE DATE	STANDARD NO.	DRAWING TITLE	NO. OF SHEETS	EFFECTI\ DATE
703.10J	CONCRETE SINGLE BOX CULVERT – STRAIGHT WINGS (SQUARED)	3	01/01/2021	901.00AB	HIGHWAY LIGHTING – POLES, FOUNDATION & APPURTENANCES FOR 30' M.H.	4	01/01/202
703.11J	CONCRETE SINGLE BOX CULVERT – FLARED WINGS (SQUARED)	3	01/01/2021	901.01AJ	HIGHWAY LIGHTING – POLES, FOUNDATION & APPURTENANCES FOR 45' M.H.	6	01/01/20
703.12J	CONCRETE SINGLE BOX CULVERT – STRAIGHT WINGS (LEFT ADVANCE)	3	01/01/2021	901.02B	HIGHWAY LIGHTING – CABLE, CONDUIT AND TRENCHING	1	04/01/20
703.13J	CONCRETE SINGLE BOX CULVERT – FLARED WINGS (LEFT ADVANCE)	3	01/01/2021	901.30F	HIGHWAY LIGHTING – BASE MOUNTED CONTROL STATION	2	04/01/20
′03.14J	CONCRETE SINGLE BOX CULVERT – STRAIGHT WINGS (RIGHT ADVANCE)	3	01/01/2021	901.80D	HIGHWAY LIGHTING – POWER SUPPLY ASSEMBLY – SECONDARY SERVICE	2	04/01/20
'03.15E	CONCRETE SINGLE BOX CULVERT – FLARED WINGS (RIGHT ADVANCE)	3	01/01/2021	901.85B	HIGHWAY LIGHTING SYMBOLS	1	04/01/20
703.16	CONCRETE SINGLE BOX CULVERT – CUT SECTIONS	1	01/01/2021	902.00Q	TRAFFIC SIGNALS	2	07/01/2
703.17A	CONCRETE SINGLE BOX CULVERT – MEMBER SIZES AND REINFORCEMENT	14	07/01/2023	902.05	TRAFFIC SIGNALS – ACCESSIBLE PEDESTRIAN SIGNALS	2	04/01/2
703.37C	CONCRETE BOX CULVERT – EXTERIOR WING REINFORCEMENT	2	04/01/2011	902.10Q	TRAFFIC SIGNALS – CONTROLLERS CONDUIT LOCATION	1	04/01/20
703.38A	CONCRETE BOX CULVERT – CUTTING DETAILS	2	10/01/2009	902.15K	TRAFFIC SIGNALS – POWER SUPPLY ASSEMBLY	3	07/01/20
703.40H	CONCRETE DOUBLE BOX CULVERT – STRAIGHT WINGS (SQUARE)	3	01/01/2021	902.20G	TRAFFIC SIGNALS – CONCRETE PULL BOXES	3	04/01/20
/03.41H	CONCRETE DOUBLE BOX CULVERT – FLARED WINGS (SQUARE)	3	01/01/2021	902.21C	TRAFFIC SIGNALS – TELEPHONE INTERCONNECT	1	03/01/1
703.42H	CONCRETE DOUBLE BOX CULVERT – STRAIGHT WINGS (LEFT ADVANCE)	3	01/01/2021	902.30P	TRAFFIC SIGNALS – POST BASES	2	07/01/2
'03.43H	CONCRETE DOUBLE BOX CULVERT – FLARED WINGS (LEFT ADVANCE)	3	01/01/2021	902.40R	TRAFFIC SIGNALS – TUBULAR STEEL POSTS	3	04/01/2
'03.44H	CONCRETE DOUBLE BOX CULVERT – STRAIGHT WINGS (RIGHT ADVANCE)	3	01/01/2021	902.50M	TRAFFIC SIGNALS – INDUCTION LOOP DETECTORS	2	04/01/2
'03.45C	CONCRETE DOUBLE BOX CULVERT – FLARED WINGS (RIGHT ADVANCE)	3	01/01/2021	902.70Q	TRAFFIC SIGNALS – RIGID SPAN WIRE DETAILS	3	01/01/2
03.46	CONCRETE DOUBLE BOX CULVERT – CUT SECTION	1	01/01/2021	902.80L	TRAFFIC SIGNALS – TRAFFIC SIGNAL SYMBOLS	1	04/01/2
03.47A	CONCRETE DOUBLE BOX CULVERT – MEMBER SIZES AND REINFORCEMENT	27	07/01/2023	903.01J	STANDARD ARROW DETAILS	2	10/01/2
03.60E	CONCRETE BOX STRUCTURE – PIPE INLET	1	07/01/2001	903.02AP	HIGHWAY SIGNING	8	10/01/2
03.80H	CONCRETE TRIPLE BOX CULVERT – STRAIGHT WINGS (SQUARE)	3	01/01/2021	903.03BR	POST INSTALLATION AND SIGN MOUNTING DETAILS	16	07/01/2
03.81H	CONCRETE TRIPLE BOX CULVERT – FLARED WINGS (SQUARE)	3	01/01/2021	903.04F	HIGHWAY SIGNING – WEIGH STATION	1	02/01/2
703.82H	CONCRETE TRIPLE BOX CULVERT – STRAIGHT WINGS (LEFT ADVANCE)	3	01/01/2021	903.05L	HIGHWAY SIGNING – TUBULAR SUPPORT STEEL – TYPE S, ONE TUBE	2	10/01/2
03.83H	CONCRETE TRIPLE BOX CULVERT – FLARED WINGS (LEFT ADVANCE)	3	01/01/2021	903.06L	HIGHWAY SIGNING – TUBULAR SUPPORT STEEL – TYPE S, TWO TUBE	2	10/01/2
703.84H	CONCRETE TRIPLE BOX CULVERT – STRAIGHT WINGS (RIGHT ADVANCE)	3	01/01/2021	903.07L	HIGHWAY SIGNING – TUBULAR SUPPORT STEEL – TYPE C	2	10/01/2
703.85C	CONCRETE TRIPLE BOX CULVERT – FLARED WINGS (RIGHT ADVANCE)	3	01/01/2021	903.08K	HIGHWAY SIGNING – TUBULAR SUPPORT STEEL – TYPE B	2	10/01/2
703.86	CONCRETE TRIPLE BOX CULVERT – CUT SECTIONS	1	01/01/2021	903.10BE	OVERHEAD SIGN TRUSSES – ALUMINUM	* 6	10/01/2
703.87A	CONCRETE TRIPLE BOX CULVERT – MEMBER SIZES AND REINFORCEMENT	27	07/01/2023	903.12AA	OVERHEAD SIGN TRUSSES – BUTTERFLY AND CANTILEVER STRUCTURAL STEEL	7	01/01/2
706.35H	BAR SUPPORTS FOR CONCRETE REINFORCEMENT	1	07/01/2023	903.60AC	OVERHEAD SIGN TRUSSES - SUPPERPET AND CANTILEVER STRUCTURAL STEEL	5	01/01/2
712.40L	STEEL DAMS AT EXPANSION JOINTS	1	10/01/2019	303.00AC	OVERTIEAD SIGN TRUSSES - STRUCTURAL STEEL	5	01/01/2
725.00C	CORRUGATED METAL PIPE INSTALLATION METHODS	5	04/01/2011				
725.31C	METAL CURTAIN WALL AND METAL INLETS	5	07/01/2004				
		2	04/01/2015				
26.30J	RIGID CULVERT INSTALLATION METHODS	2					
30.00E	THERMOPLASTIC PIPE INSTALLATION METHODS	2	04/01/2015				
31.00U	PRECAST MANHOLES	2	07/01/2016				
731.10S	PRECAST DROP INLET	8	01/01/2022				
732.00S	FLARED END SECTION	3	07/01/2021				
32.05D		2	01/01/2021				
32.10H	SAFETY SLOPE END SECTION	3	01/01/2021				
33.00	PRECAST CONCRETE BOX CULVERT TIES	1	07/01/2021				
05.00	SEEDING	1	07/01/2022				
306.10K	TEMPORARY EROSION CONTROL MEASURES	6	01/01/2023				
08.00	TYPICAL PLANTING ILLUSTRATIONS	3	07/01/2004				


SHEET 2 OF 2



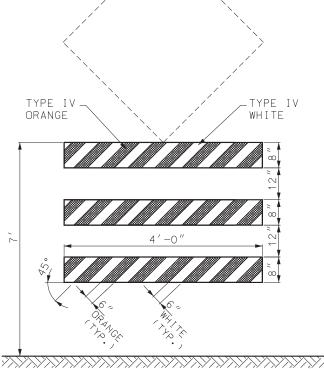
DIRECTION END OF ON	OF TRAFFICE WAY BRIDO	EXIT END OF BRID C (BOTH SIDES AT GES). SURFACE AN TRAVELED WAY.	EXIT			
NG (IF SHOW	N ON ROADWA	AY PLANS) *				
		TREATMENT — Roadway plans				
-EDGE OF PA Structure	VEMENT					
EDGE OF PAV STRUCTURE	SHOL EMENT SHOV	JLDER TREATMENT /n on roadway pl/	ANS			
NG	CASE FILL S	LOPE PROTECTION				
5) *	2 ROCK B WITH C J FILL S	LANKET FILL SLOF LANKET FILL SLOF ONCRETE SLOPE PF LOPE WITH PARTIA LANKET	PE ROTECTION			
	4 FILL S	LOPE WITH CONCRE PROTECTION	TE			
	PLANS 606.0	0, 606.22, 606.2 ND 606.80 FOR DE				
RDRAILS AND BRIDGE ANCHOR SECTIONS.						
BRIDGE PLA		PROACH SLAB (MIN	OR ROAD),			
ISTRUCT DRAI IN SHOWN ON		ND/OR FILL SLOPE ANS,	PROTECTION			
IDING EXCAVA	TION, WILL	, COMPLETE IN PL BE PAID FOR AS WILL BE PAID SEP	TYPE 1 ROCK			
Mado		I HIGHWAYS AND TR	ANSPORTATION COMMISSION			
			105 WEST CAPITOL N CITY, M0 65102 (1-888-275-6636)			
TRAVIS D. KOESTNER NUMBER PE-30042	PAVI	N FLUME, SH NG AND FILL AT BRIDGE EN	SLOPE			
THIS SHEET HAS BEEN SALED AND DATED ELECTRONICALLY.		MINOR AND L VOLUME ROUTE				
ATE EFFECTIVE: ATE PREPARED:	10/1/2023	609.40U	SHEET NO. 3 OF 3			



POST TYPE				
U-CHANNEL	WOOD	PERFORATED SQUARE STEEL TUBING	FD AND	
- 3.0 LB./FT.	1 - 4" X 4"*	1 - 2" 12 GA*	SFAI	
- 3.0 LB./FT.	2 - 4" X 4" 1 - 4" X 6"*	2 - 2'' 12 GA. 1 - $2\frac{1}{2}'' 12$ GA.	FI ECTRONICALLY	
- 3.0 LB./FT.	2 - 4" X 6"	3 - 2" 12 GA·**		
- 3.0 LB./FT.	2 - 4" X 6"	N⁄A	RFFN	
NZA	2 - 6" X 6"	N⁄A	IT HAS	



24″



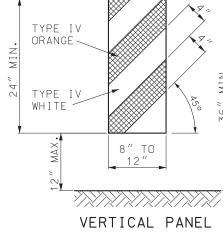
ADVANCE WARNING RAIL SYSTEM

MAXIMUM WEIGHT OF SIGN SHALL NOT EXCEED 25 LBS.

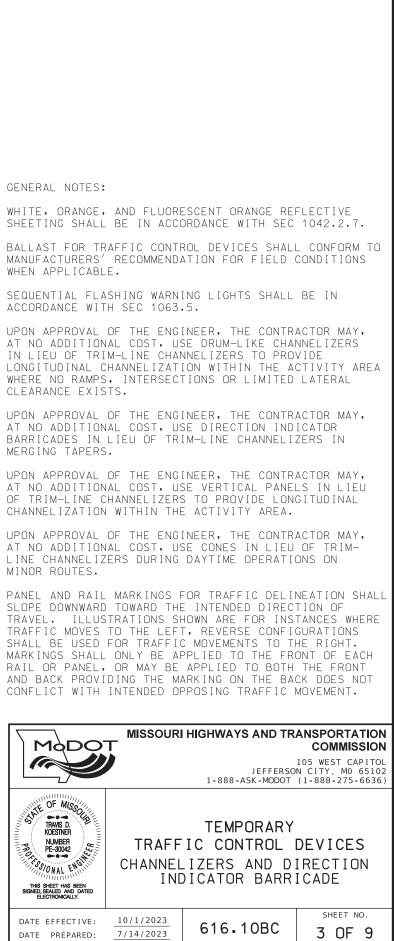
THE SIGN AND RAIL SYSTEM MAY BE MOUNTED AS TWO SEPARATE CRASHWORTHY DEVICES. THE RAIL SYSTEM SHALL BE LOCATED DIRECTLY IN FRONT OF THE SIGN WITH 7 TO 10 FEET SEPARATING THE TWO DEVICES.

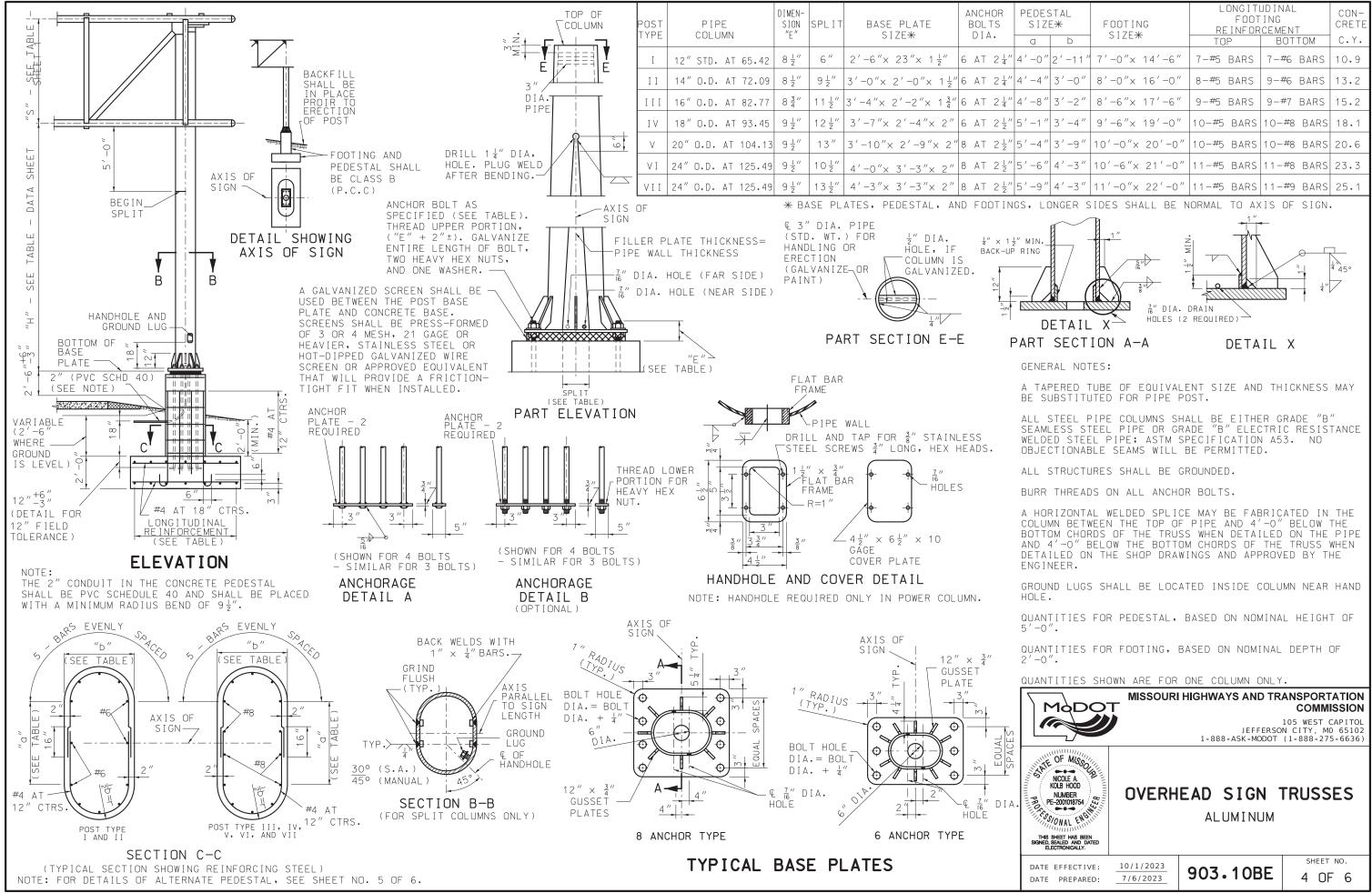
WHERE MARKING IS NOT PROVIDED ON THE BACKSIDE, STRIPS OF 3" WIDE TYPE IV ORANGE SHEETING MAY BE APPLIED TO THE ENDS OF EACH RAIL

WHITE AND ORANGE REFLECTIVE SHEETING SHALL BE IN ACCORDANCE WITH



VERTICAL PANELS SHALL BE SECURELY ATTACHED TO A SUPPORT THAT IS PORTABLE, CAPABLE OF REMAINING UPRIGHT AND ENTIRELY FREE STANDING.





						_
DESTAL IZE *		FOOTING SIZE *	LONGIT FOOT REINFOF	CON- CRETE	DATED.	
ן	b	SIZET	TOP	BOTTOM	С.Ү.	AND
-0″	2′-11″	7′-0″× 14′-6″	7 <i>-#</i> 5 BARS	7-#6 BARS	10.9	ALED
-4 ″	3′-0″	8′-0″× 16′-0″	8-#5 BARS	9-#6 BARS	13.2	Y SE
-8 ″	3′-2″	8′-6″× 17′-6″	9 <i>-#</i> 5 BARS	9-#7 BARS	15.2	ICALL
-1 ″	3′-4″	9′-6″× 19′-0″	10-#5 BARS	10-#8 BARS	18.1	CTRONI
-4 ″	3′-9″	10'-0"× 20'-0"	10-#5 BARS	10-#8 BARS	20.6	Ē
-6″	4′-3″	10′-6″× 21′-0″	11-#5 BARS	11-#8 BARS	23.3	BEEN
-9″	4′-3″	11'-0"× 22'-0"	11-#5 BARS	11-#9 BARS	25.1	HAS